

Lower Thames Crossing

6.2 Environmental Statement Figures

Figure 7.17 - Representative Viewpoints - Winter and Summer Views (1 of 8)

APFP Regulation 5(2)(a)

Infrastructure Planning

(Applications: Prescribed Forms and Procedure)

Regulations 2009

Volume 6

DATE: October 2022

Planning Inspectorate Scheme Ref: TR010032 Application Document Ref: TR010032/APP/6.2

VERSION: 1.0

WINTER REPRESENTATIVE PHOTOGRAPHY

SUMMER REPRESENTATIVE PHOTOGRAPHY

Status
S8
Revision
P01
Application Document No. TR010032/APP/6.2 LOWER THAMES CROSSING Drawn BB
Checked HP
Approved SK Date - 05/08/2022 LOWER THAMES CROSSING national highways Date - 05/08/2022 Figure 7.17 5th Floor Beaufort House Representative Viewpoints - Winter and Summer Views BB HP SK P01 S8 05/08/2022 First Issued 15 St Botolph Street - Project Features (Construction) Drawing number
HE540039-CJV-ELS-SZP_ZZ000000_Z-DR-LV-00001 Drawn Chck'd Apprv Rev Status Rev. Date Purpose of revision London EC3A 7DT - Project Features (Extent of Order Limits)


HE540039-CJV-ELS-SZP_ZZ000000_Z-DR-LV-00001.dwg



Date - 05/08/2022 Figure 7.17 5th Floor Beaufort House Application Document No. TR010032/APP/6.2 Camera: Canon EOS 6D MkII
Lens: Canon EF 50mm f/1.8 STM
Equipment: Manfrotto MA 454 Micro Positioning Plate
Manfrotto SBH-100 Ball Head Approved SK Date - 05/08/2022 Distance to Order Limits: Representative Viewpoints - Winter and Summer Views Tripod Height: 1.5m View Direction (Centre of View): Viewpoint Grid Reference: 571476E, 170872N GPS Accuracy: Tripod Height: 1.5m View Direction
Viewpoint Ground Height: 59.7m AOD (Centre of View):
Viewpoint Grid Reference: 571476E, 170872N GPS Accuracy: P01 S8 05/08/2022 First Issued BB HP SK 15 St Botolph Street Viewpoint S-01 (Centre of View): Drawn Chck'd Appro HE540039-CJV-ELS-SZP_ZZ000000_Z-DR-LV-00109 Rev Status Rev. Date Purpose of revision London EC3A 7DT Sheet 1 of 1

HE540039-CJV-ELS-SZP_ZZ000000_Z-DR-LV-00109.dwg









P01 S8 05/08/2022 First Issued BB HP SK Drawn Chck'd Appro Rev Status Rev. Date Purpose of revision

Camera: Canon EOS 6D MkII
Lens: Canon EF 50mm f/1.8 STM
Equipment: Manfrotto MA 454 Micro Positioning Plate
Manfrotto SBH-100 Ball Head

Winter Viewpoint (Top): S-04
Date and Time: S-04
05/03/2019 14:24

Tripod Height: 1.5m View Direction
Viewpoint Ground Height: 74.5m AOD (Centre of View):
Viewpoint Grid Reference: 569468E, 169612N GPS Accuracy: (Centre of View):

28/05/2019 16:20 FL, Max Aperture: 50mm, 1.75 Distance to Orde View Direction Viewpoint Ground Height: 74.5m AOD (Centre of View): Viewpoint Grid Reference: 569468E, 169612N GPS Accuracy:

Distance to Order Limits: View Direction (Centre of View):



LOWER THAMES CROSSING


5th Floor Beaufort House 15 St Botolph Street London EC3A 7DT

LOWER THAMES CROSSING


Figure 7.17 Representative Viewpoints - Winter and Summer Views Viewpoint S-04

Sheet 1 of 1

Date - 05/08/2022 Date - 05/08/2022 Application Document No. TR010032/APP/6.2 Approved SK Date - 05/08/2022 HE540039-CJV-ELS-SZP_ZZ000000_Z-DR-LV-00112




HE540039-CJV-ELS-SZP_ZZ000000_Z-DR-LV-00114.dwg






















HE540039-CJV-ELS-SZP_ZZ000000_Z-DR-LV-00126.dwg











If you need help accessing this or any other National Highways information, please call **0300 123 5000** and we will help you.

© Crown copyright 2022.

You may re-use this information (not including logos) free of charge in any format or medium, under the terms of the Open Government Licence. To view this licence:

visit www.nationalarchives.gov.uk/doc/open-government-licence/

write to the Information Policy Team,
The National Archives, Kew, London TW9 4DU,
or email psi@nationalarchives.gsi.gov.uk.

Mapping (where present): © Crown copyright and database rights 2022 OS 100030649. You are permitted to use this data solely to enable you to respond to, or interact with, the organisation that provided you with the data. You are not permitted to copy, sub-license, distribute or sell any of this data to third parties in any form.

If you have any enquiries about this publication email info@nationalhighways.co.uk or call 0300 123 5000*.

*Calls to 03 numbers cost no more than a national rate call to an 01 or 02 number and must count towards any inclusive minutes in the same way as 01 and 02 calls. These rules apply to calls from any type of line including mobile, BT, other fixed line or payphone. Calls may be recorded or monitored.

Printed on paper from well-managed forests and other controlled sources when issued directly by National Highways.

Registered office Bridge House, 1 Walnut Tree Close, Guildford GU1 4LZ

National Highways Company Limited registered in England and Wales number 09346363