

## **Lower Thames Crossing**

**6.2 Environmental Statement Figures** 

Figure 7.17 - Representative Viewpoints - Winter and Summer Views (2 of 8)

APFP Regulation 5(2)(a)

Infrastructure Planning

(Applications: Prescribed Forms and Procedure)


Regulations 2009


Volume 6

**DATE:** October 2022

Planning Inspectorate Scheme Ref: TR010032 Application Document Ref: TR010032/APP/6.2

**VERSION:** 1.0

















		Well to	THELAKE	Approximate extent of Order Limits				
P01         S8         05/08/2022         First Issued         BB         HP         SK           Rev         Status         Rev. Date         Purpose of revision         Drawn         Chck'd         Approx	For location see Figure 7.16 - Visual Effects Drawing with Representative Viewpoint Locations  Camera: Canon EOS 6D MkII Lens: Canon EF 50mm f/1.8 STM Equipment: Manfrotto MA 454 Micro Positioning Plate Manfrotto SBH-100 Ball Head	Winter Viewpoint (Top): S-17 Date and Time: 07/03/2019 12:09  FL, Max Aperture: 50mm, 1.75 Tripod Height: 1.5m Viewpoint Ground Height: 89.9m AOD (Centre of View): Viewpoint Grid Reference: 567389E, 169920N GPS Accuracy:	Summer Viewpoint: S-17 Date and Time: 29/05/2019 16:44  Limits: Om FL, Max Aperture: 50mm, 1.75 Tripod Height: 1.5m View Direction (Centre of View): 5m Viewpoint Ground Height: 89.9m AOD (Centre of View): GPS Accuracy:	om s national highways	LOWER THAMES CROSSING  5th Floor Beaufort House  15 St Botolph Street  London EC3A 7DT	Project LOWER THAMES CROSSING  Drawing title Figure 7.17  Representative Viewpoints - Winter and Summer Views Viewpoint S-17 Sheet 1 of 2	Drawn         BB         Date - 05/08/2022           Checked         HP         Date - 05/08/2022           Approved         SK         Date - 05/08/2022           Drawing number         HE540039-CJV-ELS-SZP_ZZ000000_Z-D	Status S8 Revision P01 Application Document No. TR010032/APP/6.2


HE540039-CJV-ELS-SZP\_ZZ000000\_Z-DR-LV-00145.dwg







LOWER THAMES CROSSING Date - 05/08/2022 LOWER THAMES CROSSING Winter Viewpoint (Top): S-17 national highways hecked HP Date - 05/08/2022 Figure 7.17 - Camera: Canon EOS 6D MkII
Lens: Canon EF 50mm f/1.8 STM
Equipment: Manfrotto MA 454 Micro Positioning Plate
Manfrotto SBH-100 Ball Head 5th Floor Beaufort House Application Document No. TR010032/APP/6.2 Date - 05/08/2022 Approved SK Representative Viewpoints - Winter and Summer Views View Direction (Centre of View): P01 S8 05/08/2022 First Issued BB HP SK 15 St Botolph Street Viewpoint Ground Height: 89.9m AOD (Centre of View): Viewpoint Grid Reference: 567389E, 169920N GPS Accuracy: Viewpoint S-17 Viewpoint Ground Height: 89.9m AOD (Centre of View): Drawn Chck'd Appro HE540039-CJV-ELS-SZP\_ZZ000000\_Z-DR-LV-00146 Rev Status Rev. Date Purpose of revision Viewpoint Grid Reference: 567389E, 169920N GPS Accuracy: London EC3A 7DT Sheet 2 of 2 HE540039-CJV-ELS-SZP\_ZZ000000\_Z-DR-LV-00146.dwg








HE540039-CJV-ELS-SZP\_ZZ000000\_Z-DR-LV-00149.dwg

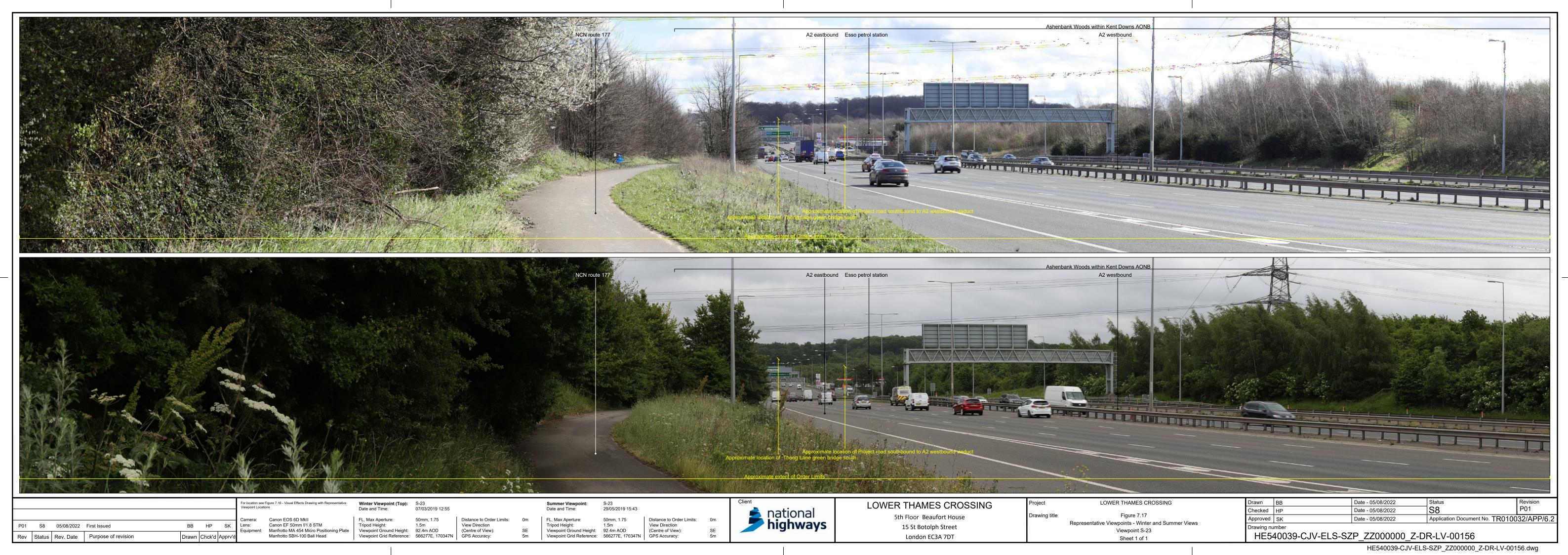










Approximate extent of Marling Cross compound 1			Approximate location of Project	a road southbound to A2 westbound viaduct  Approximate extend of Order Limits			
P01 S8 05/08/2022 First Issued  Rev Status Rev. Date Purpose of revision	BB HP SK  Drawn Chck'd Apprv'd  For location see Figure 7.16 - Visual Effects Drawing with Representative Viewpoint Locations  Camera: Canon EOS 6D MkII Lens: Canon EF 50mm f/1.8 STM Equipment: Manfrotto MA 454 Micro Positioning Plate Manfrotto SBH-100 Ball Head	Date and Time: 07/03/2019 13:30  FL, Max Aperture: 50mm, 1.75 Tripod Height: 1.65m Distance to Order Limits: View Direction	Summer Viewpoint:         S-22           Date and Time:         29/05/2019 15:33           0m         FL, Max Aperture:         50mm, 1.75         Distance to Order Limits:         0m           Tripod Height:         1.65m         View Direction         View Direction           Viewpoint Ground Height:         82.4m AOD         (Centre of View):         ESE           Viewpoint Grid Reference:         565953E, 170432N         GPS Accuracy:         5m	national highways	LOWER THAMES CROSSING  5th Floor Beaufort House  15 St Botolph Street  London EC3A 7DT	Project LOWER THAMES CROSSING  Drawing title Figure 7.17  Representative Viewpoints - Winter and Summer Views  Viewpoint S-22  Sheet 1 of 1	Drawn         BB         Date - 05/08/2022         Status         Revision P01           Checked         HP         Date - 05/08/2022         S8         P01           Approved         SK         Date - 05/08/2022         Application Document No. TR010032/APP/6.2           Drawing number         HE540039-CJV-ELS-SZP_ZZ000000_Z-DR-LV-00155











If you need help accessing this or any other National Highways information, please call **0300 123 5000** and we will help you.

## © Crown copyright 2022.

You may re-use this information (not including logos) free of charge in any format or medium, under the terms of the Open Government Licence. To view this licence:

visit www.nationalarchives.gov.uk/doc/open-government-licence/

write to the Information Policy Team,
The National Archives, Kew, London TW9 4DU,
or email psi@nationalarchives.gsi.gov.uk.

Mapping (where present): © Crown copyright and database rights 2022 OS 100030649. You are permitted to use this data solely to enable you to respond to, or interact with, the organisation that provided you with the data. You are not permitted to copy, sub-license, distribute or sell any of this data to third parties in any form.

If you have any enquiries about this publication email info@nationalhighways.co.uk or call 0300 123 5000\*.

\*Calls to 03 numbers cost no more than a national rate call to an 01 or 02 number and must count towards any inclusive minutes in the same way as 01 and 02 calls. These rules apply to calls from any type of line including mobile, BT, other fixed line or payphone. Calls may be recorded or monitored.

Printed on paper from well-managed forests and other controlled sources when issued directly by National Highways.

Registered office Bridge House, 1 Walnut Tree Close, Guildford GU1 4LZ

National Highways Company Limited registered in England and Wales number 09346363